
# 5380 Bethel Road 80± Acres Georgetown, KY



Turn key 80 acre horse farm property with excellent location! This beautiful property is the perfect size for many equine pursuits and is very well designed for functionality and ease of use. Amenities include 21 stalls in 2 barns, 15 paddocks and 4 fields with plank fencing, round pen, and an oversized 50×50 garage with TWO apartments. The current owner has also constructed a very useful 100×40 metal storage/hay barn with 14ft overhead doors and concrete floor. 5380 Bethel Road is primarily in Scott County with 23+/- acres in Fayette County yet has a Lexington address. Only 7.1 miles to the Kentucky Horse Park, 22 mins to Keeneland and 9.4 miles to the Red Mile, and 1 mile to I-64. We look forward to calls, questions and tours from qualified buyers.

*Listing Price: \$1,750,000* 



Tom Biederman Broker 859.312.0606



859.277.2030 1076 Wellington Way Lexington, KY 40513

**BiedermanRealEstate.com** 



15 stall barn with loft





### 6 stall barn






Large 50x50 garage with 2 apartments

Apartment 1 - Second floor





Apartment 2 - First floor

Deck with beautiful views of the property





Interior of 50x50 garage with 12' overhead doors



Interior of garage with bathroom facilities and laundry



100x40 metal storage/hay barn with 14' overhead doors and concrete floor




Interior of storage/hay barn

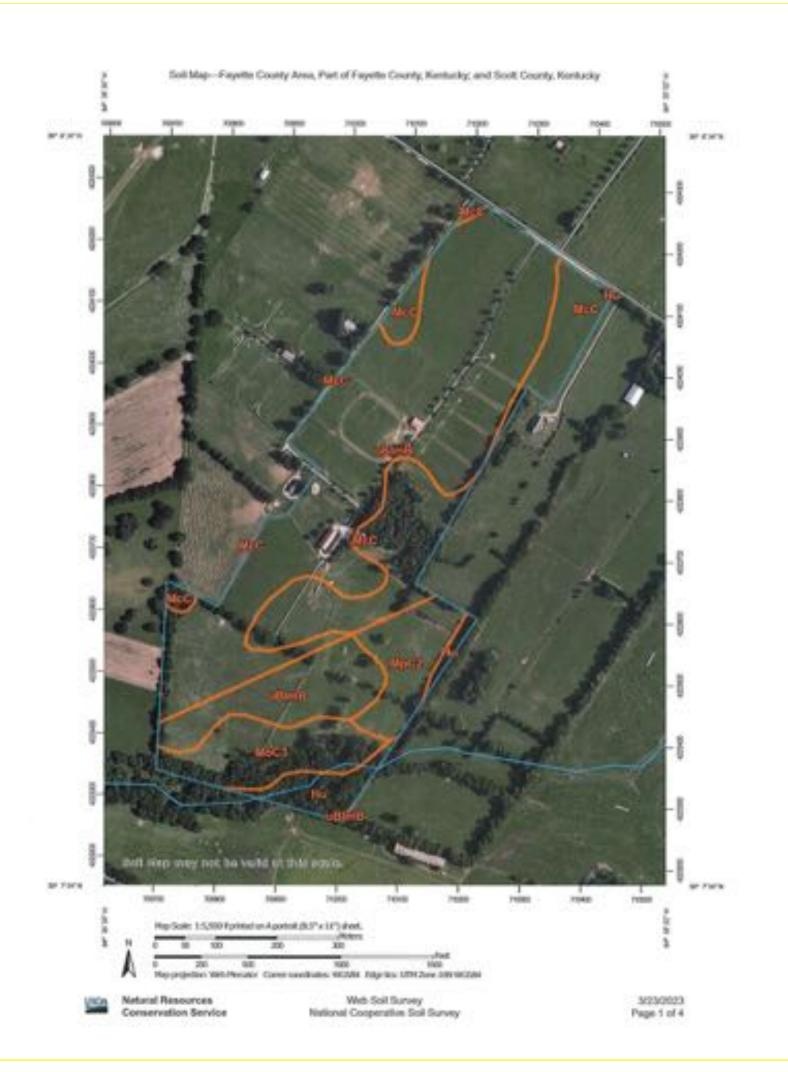


View of garage with apartments

## 15 paddocks and 4 larger fields







Map Unit Symbol	Mop Unit Name	Acres in AOI	Percent of ADI
Hu	Huntington silt loam, 0 to 4 percent alopes, occasionally foodes!	3.3	4.15
MaCa	McAles sity clas. 6 to 12 percent slopes, severely enoted	12	8.9%
MpC2	McAlee silty clay loam, 6 to 12 percent slopes, ended	85	6.8%
uttienti	Bluegrass Moury sill loams, 2 to 6 percent stopes	7.5	\$2%
Subtotale for Soil Survey Area		23.5	28.0%
Totals for Area of Interest		80.9	105.0%

#### Map Unit Legend

Map Unit Symbol	Map Unit Name	Acres in AOI	Persent of AGE
Hu	Huntington sill learn, 0 to 4 percent slopes, ecossionally flooded	0.0	0.0%
MIC	McAlee sill issee, 6 to 12 percent slopes	15.7	18.5%
dindi	Ethangtasus Maury sitt Isaams, 2 to 6 percent skipes	41.7	51.55
Bubtotals for Soil Burvey Area		\$7.5	71.05
Totals for Area of Interest		80.9	109.0%


77 Acres Maury/Actives





Biederman Real Estate will strive to represent our clients, both buyers and sellers, with the utmost responsibility. Our representatives will always work to our highest abilities to provide successful transactions for all parties.

# We Get it Done!



www.BiedermanRealEstate.com 1076 Wellington Way . Lexington. KY . 40513 859.277.2030